Melanie Lück-Vogel

mluckvogel@csir.co.za Coastal Systems Research Group CSIR Stellenbosch







INIVERSITEIT-STELLENBOSCH-UNIVE juu kennesennant - pur brawbelge par

NELSON MANDE



Deutsche Gesellschaft für Internationale Zusammenarbeit (GIZ)

On behalf of:

Federal Ministry for the Environment, Nature Conserv Building and Nuclear Safety

NATIONAL COASTAL CLIMATE CHANGE VULNERABILITY ASSESSMENT



Strategic background

- ICM Act established the legal baseline for integrated coastal and estuarine management in South Africa.
- White Paper for Sustainable Coastal Development makes provisions "to plan and manage coastal development to avoid increasing incidence and severity of natural hazards and to avoid exposure of people, property and economic activities to significant risk from dynamic coastal processes".
- DEFF is developing the coastal climate change adaptation strategy, guided by Objective 2 of the National Climate Change Adaptation Strategy: Promote the integration of climate change adaptation response into development objectives, policy, planning and implementation.
- The Threat: Climate change → expected increase in storm frequency & severity PLUS projected sea level rise PLUS population → exacerbated expected damage to infrastructure & coastal population through coastal flooding and erosion.
- However, National Coastal Management Programme from 2015 points out significant knowledge gaps related to these factors.

Previous work at national level

Coastal Vulnerability Index Assessment (DEFF, 2011-2014)

- 500m resolution, based on Delft hydrodynamic modelling and literature. Conducted for all coastal areas inhabiting ports, harbours and major urban developments, i.e. for about 70% of the South African coast line. Output: wave run-up for five defined storm scenarios and two future sea level rise scenarios assigned to the the coast line.
 - **Disadvantages:**
 - the inland inundation area in the case of these storm events was not assessed;
 - 30% of coast were not assessed
 - Relatively coarse resolution of outputs

Previous work at national level

National Coastal Assessment (DEFF, 2017-2020)

- Interdisciplinary status-quo assessment of the SA coastal space as relevant to ICMA, i.t.o. physical, chemical, biological and socio-economic aspects.
- Coastal flood and erosion were assessed using simplistic GIS methods, expert input and previous experience
- Whole SA coastline was assessed
 - <u>Disadvantages:</u>
 - No hydrodynamics considered
 - Status quo, i.e. not looking forward i.t.o. climate change and population dynamics
 - Flooding was modelled using only sandy-shore conditions (sub-optimal for rocky shores
 - Estuaries were not assessed (scale issues)

Previous work at Provincial and local level


- Higher resolution at local level
- Potentially different methods between areas
- Covering only parts of the coast

Aims of this project

- 1. To <u>develop a geospatial index</u> for the vulnerability of SA's coasts in terms of climate change impacts. These are impacts primarily associated with flooding (through storm surge, wave runup and sea level rise) and shoreline erosion;
- 2. To <u>develop an interactive decision support tool (DeST)</u> that allows the users, primarily government officials in all spheres of government, to view and assess the various aspects of coastal risk and use of the spatially explicit information for spatial planning and climate change adaptation, and
- 3. <u>To integrate that DeST with existing tools or platforms</u>
- 4. <u>To capacitate government officials to use these tools.</u>

→ Respond to the urgent need for a National Coastal Spatial Vulnerability Index to inform coastal spatial management in response to the national climate change adaptation strategy.

Interactive decision support tool (DeST)

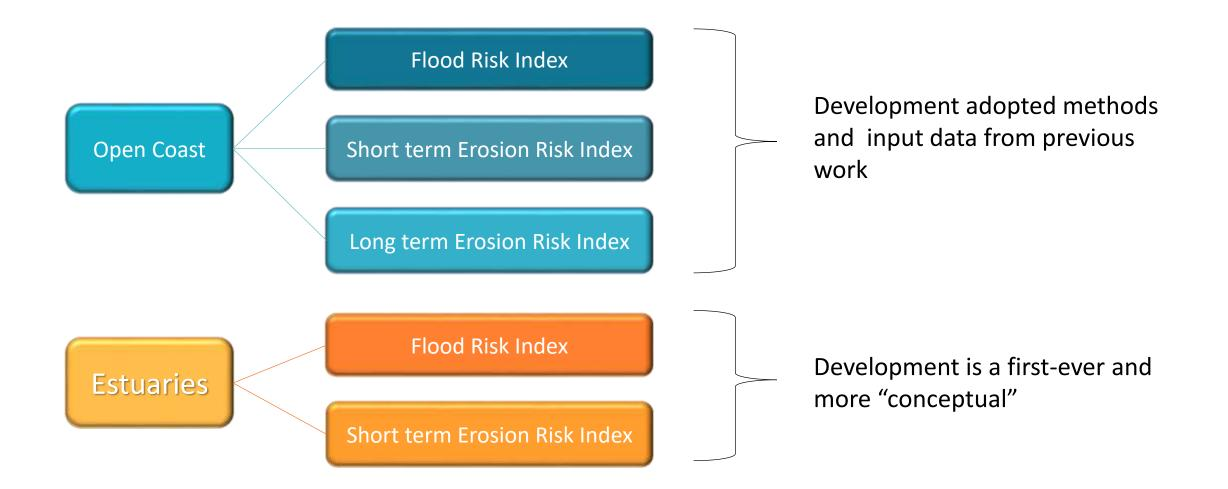


PDF version



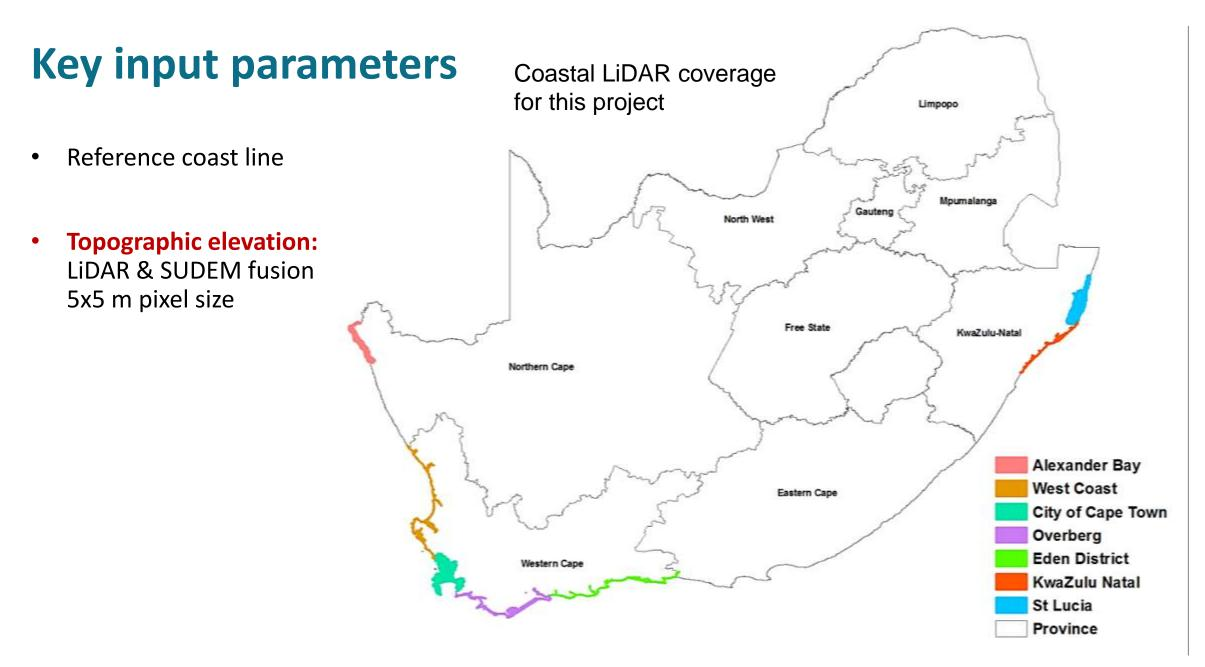
5 minutes video instruction

Technical background on indices



• Reference coast line National_Coast_Types.shp from NBA 2011



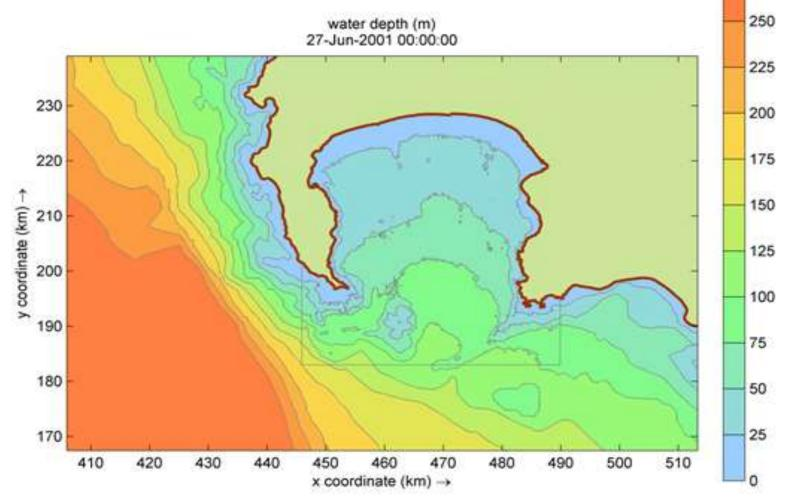


- Reference coast line
- Topographic elevation
- Sea level rise scenarios

SLR scenario (m)	Expected by year*		
0.15	2030		
0.35	2050		
0.5	2070		
1.0	2100		
2.0	2200		

*according to projections for RCP8.5 at 50%; Kopp et al. (2017).

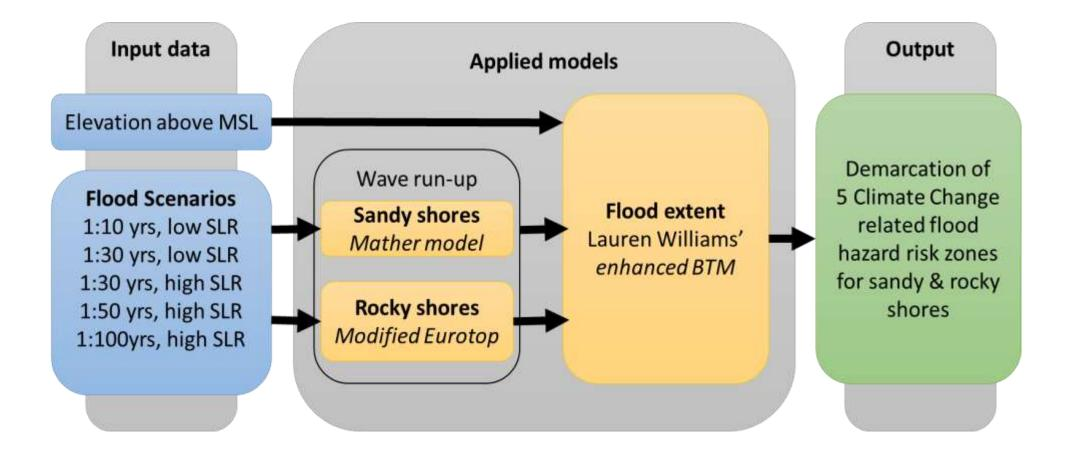
- Reference coast line
- Topographic elevation
- Sea level rise scenarios
- Bathymetry nearshore bathy interpolated from 15 m bathy contour from nautical charts



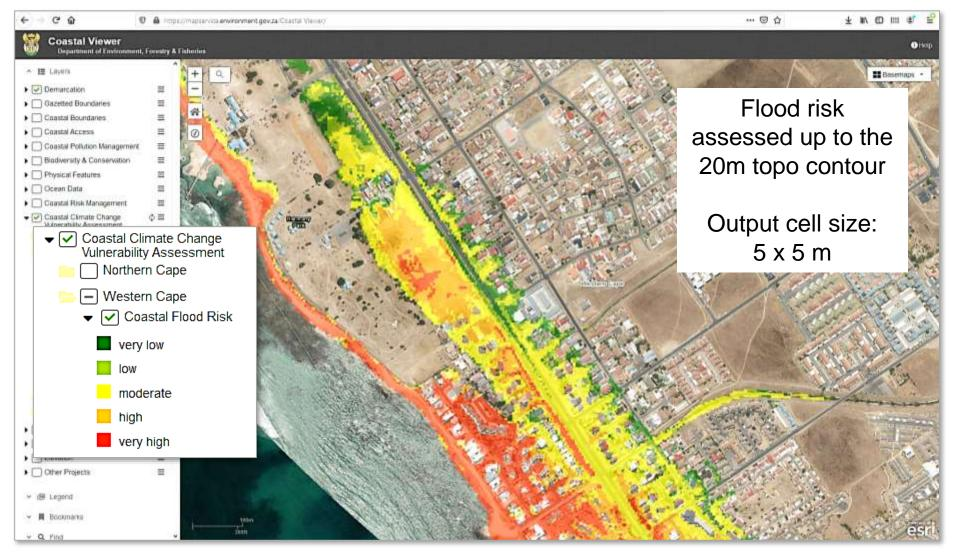
- Reference coast line
- Topographic elevation
- Sea level rise scenarios
- Bathymetry
- Wave modelling & return periods

Extreme events 1:10 yrs, 0.3 m SLR 1:30 yrs, 0.3 m SLR 1:30 yrs, 1.0 m SLR 1:50 yrs, 1.0 m SLR 1:100yrs, 1.0 m SLR

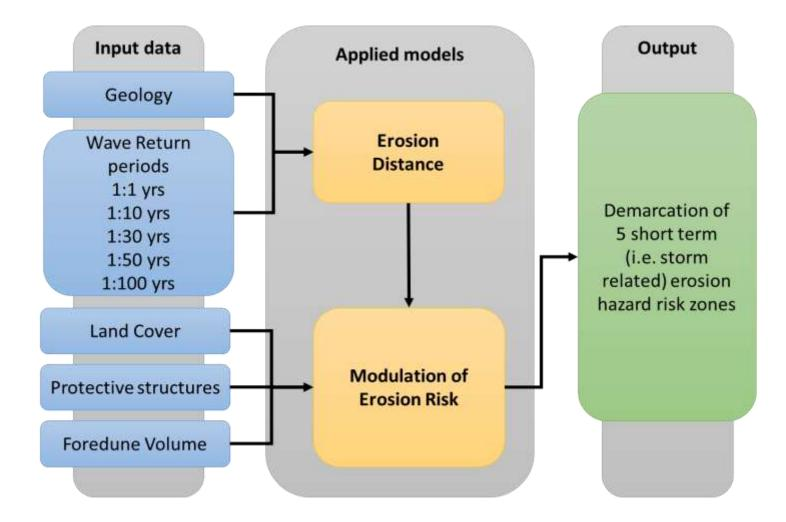
Open Coast Flood Risk Index



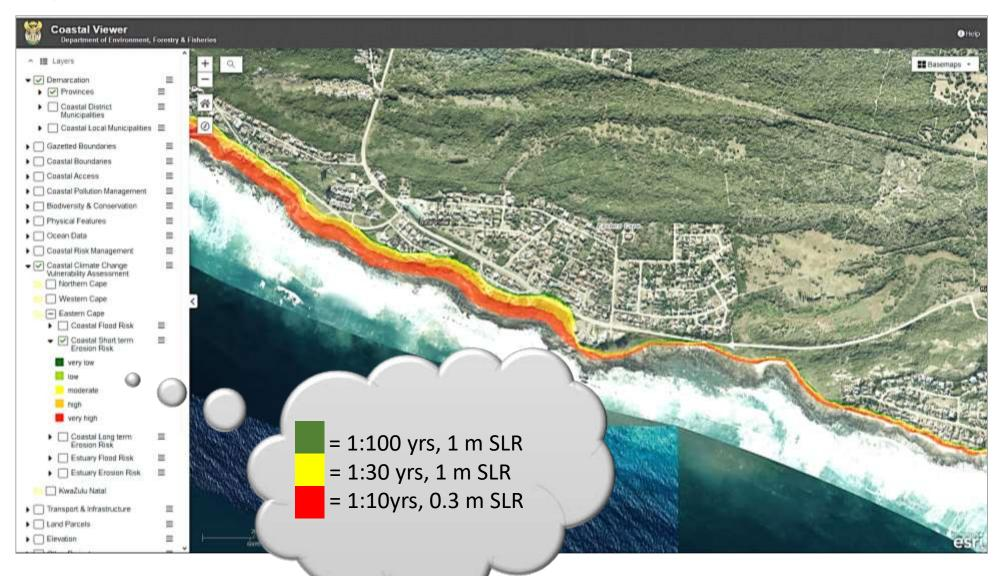
Open Coast Flood Risk Index



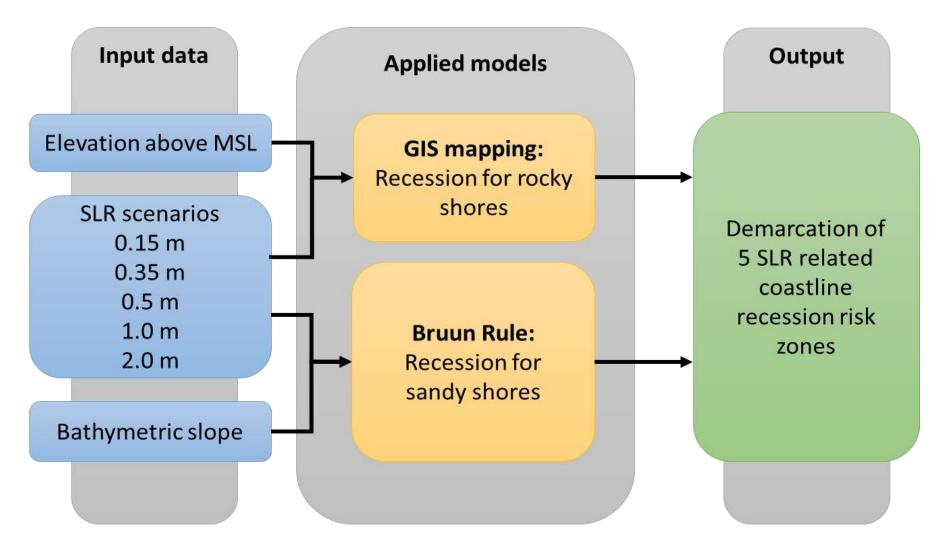
Open Coast Short Term Erosion Risk Index



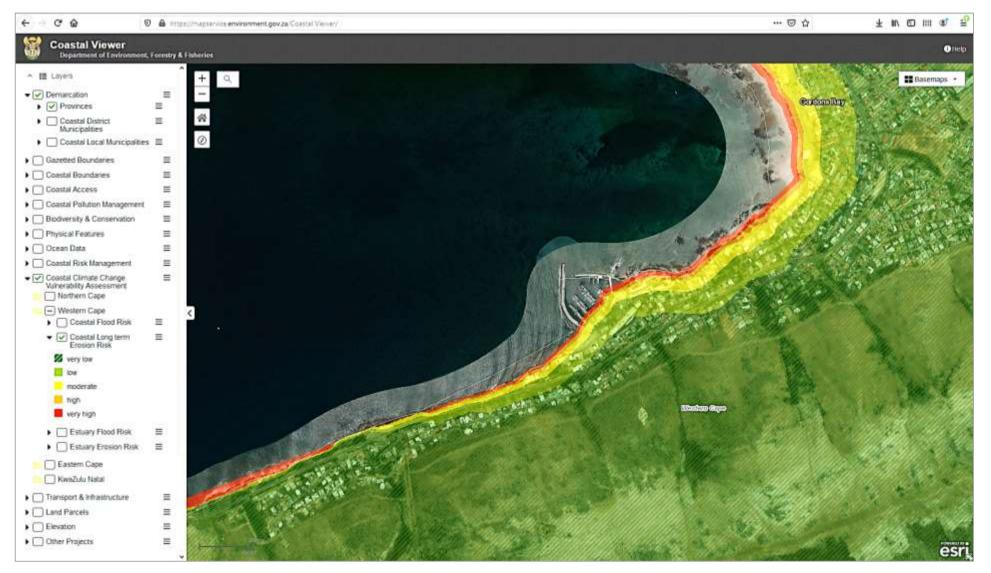
Open Coast Short Term Erosion Risk Index



Open Coast Longterm Erosion Risk Index



Open Coast Longterm Erosion Risk Index



Estuaries Flood Risk Index

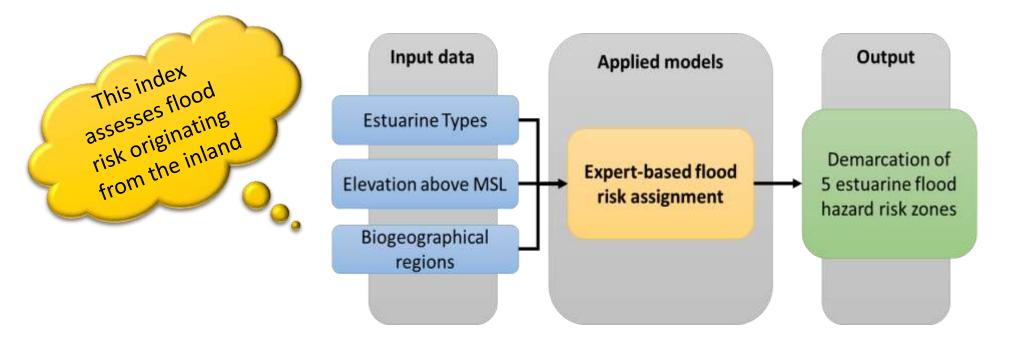


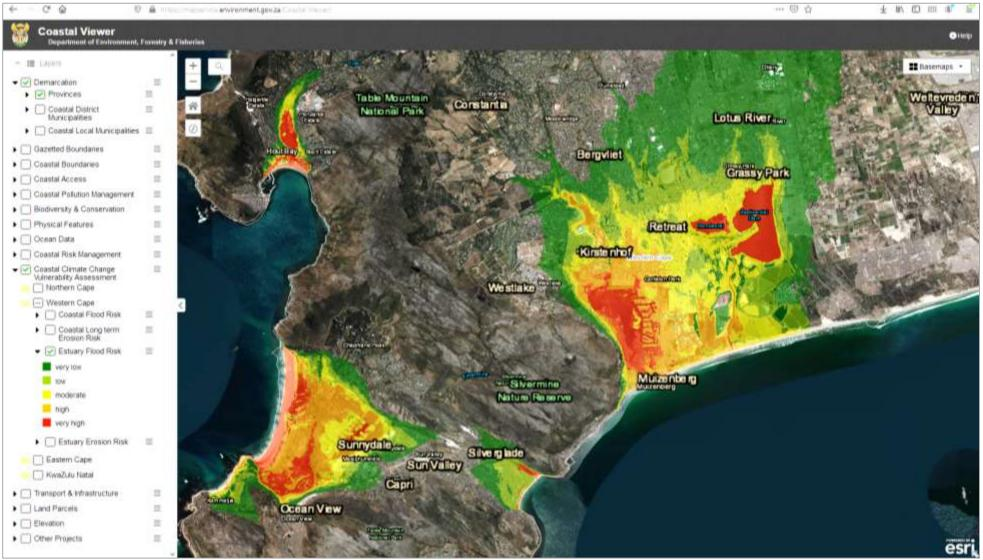
Table 11: Flood hazard ri	k categories allocated to Estuarine	Lagoon type estuarles
---------------------------	-------------------------------------	-----------------------

Contour level (m)	Cool Temperate	Warm Temperate	Subtropical	Tropical
0 - 2.5	Very High			
2.5 - 5.0	Low			
5.0 - 7.5	Very Low			7
7.5 - 10.0	Very Low			
10.0 - 12.5	Very Low			
12.5 - 15.0	Very Low			
15.0 - 17.5	Very Low			
17.5 - 20	Very Low			

Table 10: Flood hazard risk categories allocated to Estuarine Bay type estuaries

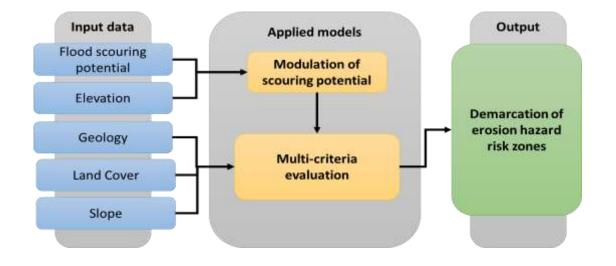
Contour level (m)	Cool Temperate	Warm Temperate	Subtropical	Tropical
0-2.5		Very High	Very High	
2.5 - 5.0		Medium	Medium	6
5.0 - 7.5		Very Low	Very Low	
7.5 - 10.0		Very Low	Very Low	
10.0 - 12.5		Very Low	Very Low	
12.5 - 15.0		Very Low	Very Low	
15.0 - 17.5		Very Low	Very Low	
17.5 - 20		Very Low	Very Low	

Estuaries Flood Risk Index



Estuaries Erosion Risk Index






Flood Scouring Potential					
	Very Low	Low	Medium	High	Very High
	1	2	3	4	5
Conceptual	Low MAR Large channel storage area	Low - moderate MAR Large - medium channel storage area	Moderate MAR Medium channel storage area	Moderate - high MAR Medium - small storage area	High MAR Small channel storage area
MAR (m ³ x10 ⁶) Channel volume (m ³)	0 - < 20	20 - < 50	50 - < 200	200 - < 400	400 – 10,000

Estuaries Erosion Risk Index

... 0 0 不要自己 + C 0 Coastal Viewer Department of Environment, Forestry & Fisheries OHelp A HE LINKS Basemaps + • 🔽 Demarcation 12 = • Provinces ugela Mouth Coastal District Municipalities 三 🔹 🔲 Guastal Local Municipalities 🗉 Gazetted Boundaries 12 Coastal Boundaries 12 12 Coastal Access Coastal Pollution Management. 11 12 Biodiversity & Conservation Physical Features = = Ocean Data 三 Coastal Risk Management Coastal Climate Change
Vulnerability Assessment 12 Thorthem Cape Western Cape Eastern Cape - KwaZulu Natal = Coastal Flood Risk Coastal Long term Erosion Risk 12 Estuary Flood Risk 12 + 🐼 Estuary Erosion Risk 🛛 🚍 very tow. IOW. moderate E high very high F Transport & Infrastructure 11 Land Parcels 12 Elevation 11 Other Projects = esri

Implications of the used methods for the Index usage

- Quality of model outputs is dependent on model input:
 - \rightarrow sub-optimal input \rightarrow suboptimal outputs
- Methods used affect output characteristics







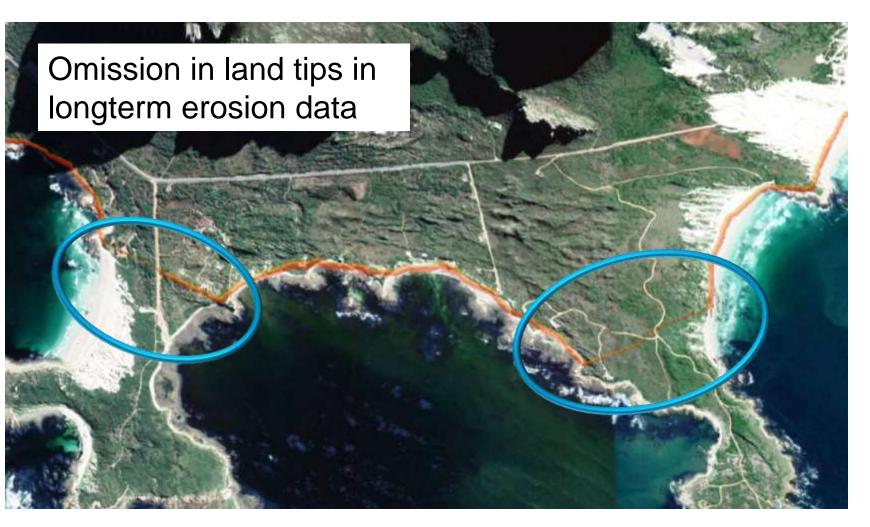
Topography does not match what is on the ground, e.g. due to development.



Topography has changed naturally

GIS related artefacts on land tips





How to access the Index GIS data?

- CoVu Offline DeST:
 - available for download (about 12 GB per Province)
 - Provided by DEFF on USB stick to government instances (full package for all 4 Provinces)
 - Allows offline viewing of 5 index layers and simple map export
- DEFF Coastal Viewer:
 - https://mapservice.environment.gov.za/Coastal%20Viewer/
 - Allows overlay of 5 risk layers with a large variety of ICM-relevant GIS data & multiple GIS functions
- Download of SHP files of 5 Risk layers
 - Allows data integration in user's own GIS environment
 - Will be possible from DEFF MIMS soon (data still in DEFF auditing process)
 - In the interim from CSIR
- Download of KMZ files for use of 5 layers in Google Earth
 - Will be possible from DEFF MIMS soon (data still in DEFF auditing process)
 - In the interim from CSIR
- DEFF Environmental Screening tool
 - 5 layers will be embedded there as input for EIA processes
- New module in OCIMS Coastal Flood Hazard Tool (in discussion)



NATIONAL COASTAL CLIMATE CHANGE VULNERABILITY ASSESSMENT

Thank you

Dr Melanie Lück-Vogel Coastal Systems Research Group CSIR Stellenbosch mluckvogel@csir.co.za

Contributors to this work

<u>CSIR:</u> Dr Melanie Lück-Vogel, Dr Lara Van Niekerk, Gert Wessels, John April <u>Stellenbosch University:</u> Dr Andre Theron, Christiaan Theron, Jessica Eichhoff, Garth Stephenson, Zani Mouton <u>Nelson Mandela University:</u> Prof Janine Adams <u>Department for Environment, Forestry & Fisheries:</u> Lauren Williams

Acknowledgements

<u>Department of Environment, Forestry & Fisheries</u>: Potlako Khati, Alinah Mthembu, Nenekazi Jukuda, Tshepiso Monnakgotla, Ryan Peter, Sibonelo Mbanjwa

<u>Deutsche Gesellschaft für Internationale Zusammenarbeit – GIZ</u>: Alexa Brown

All experts, municipal, provincial and national stakeholders consulted during this process.








UNIVERSITEIT-NEELLENDUSEH-UNIVERSITY juu kenningenneel - paar brandudge partier





On behalf of:



of the Federal Republic of Germany